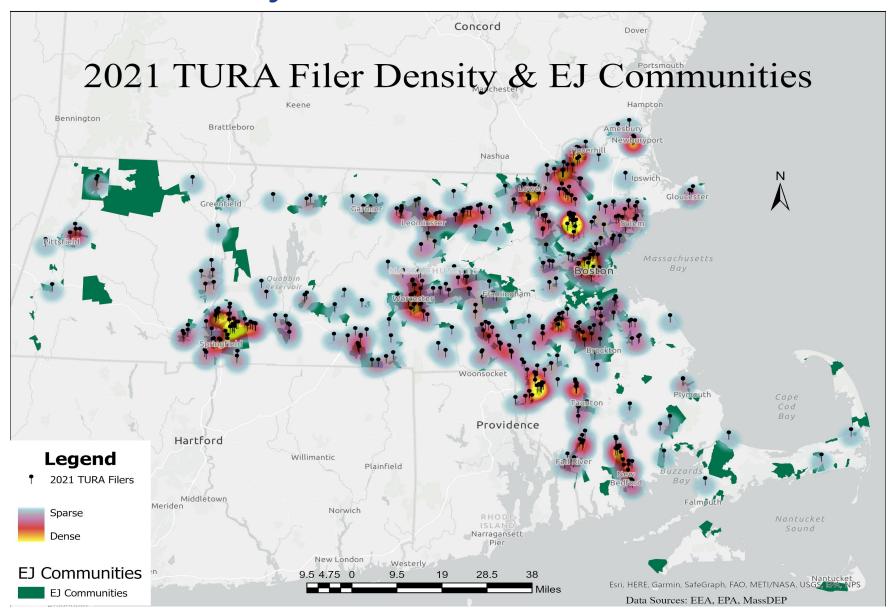


Operationalizing Environmental Justice Through TUR Planning

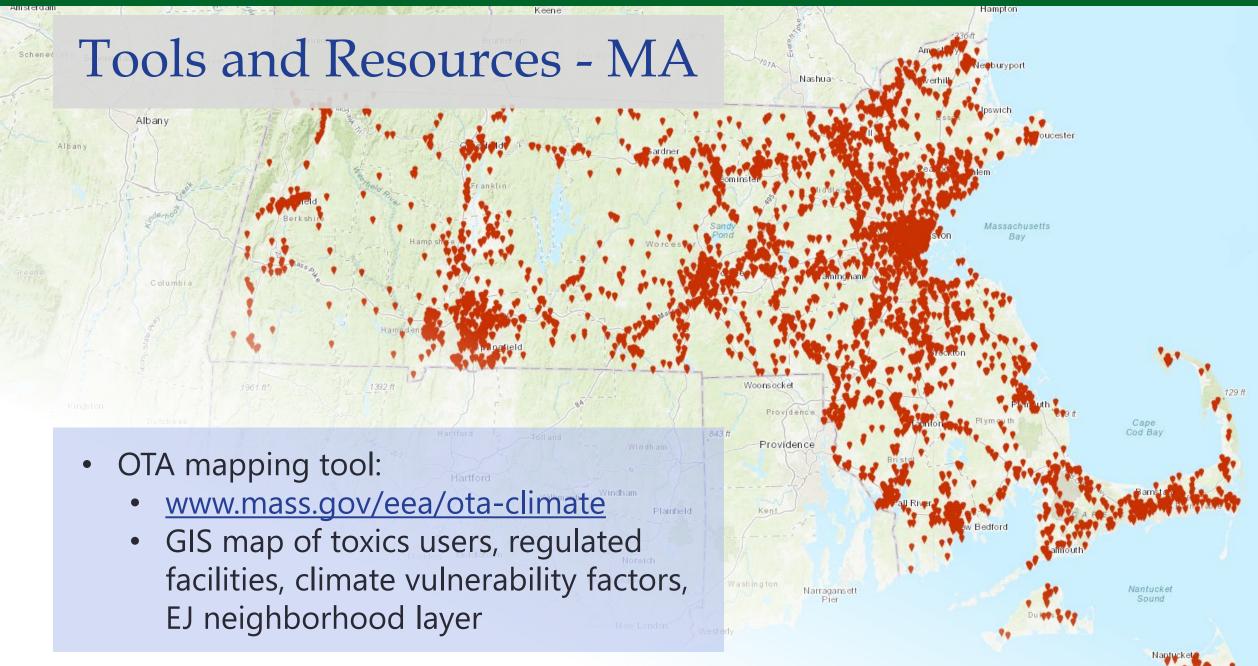
Kari Sasportas, MSW, MPH, REHS/RS
Outreach & Chemical Policy Analyst
Massachusetts Office of Technical Assistance

TURI CE Conference April 9, 2024

TURA Filer Density and Environmental Justice

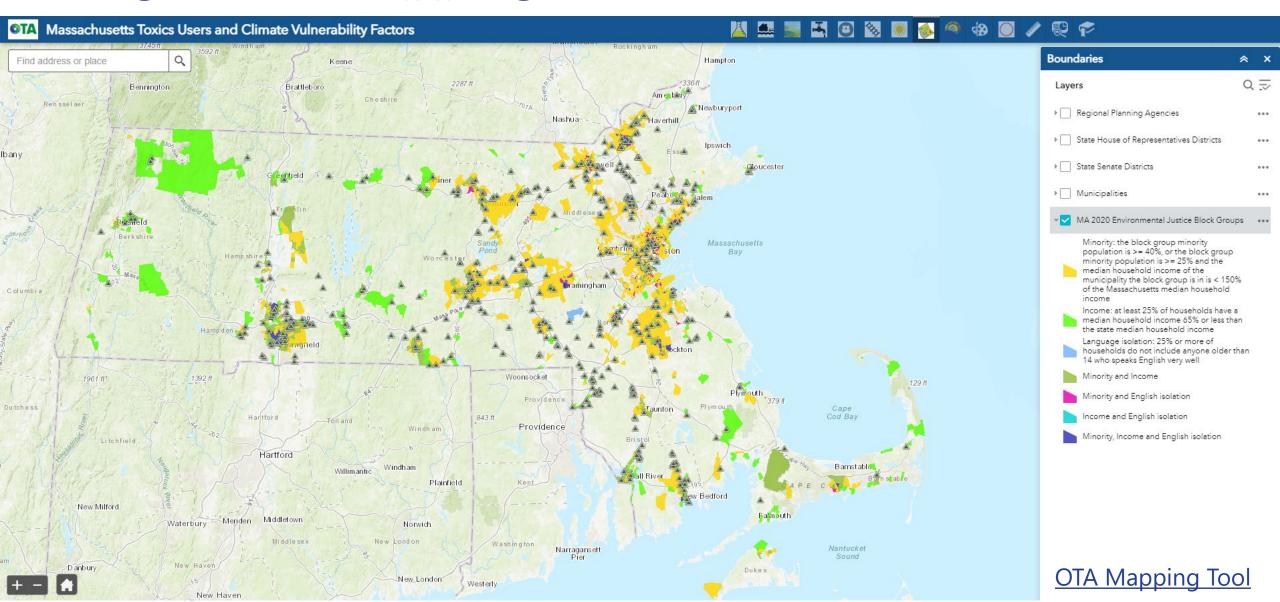


MA Office of Technical Assistance



MA Office of Technical Assistance

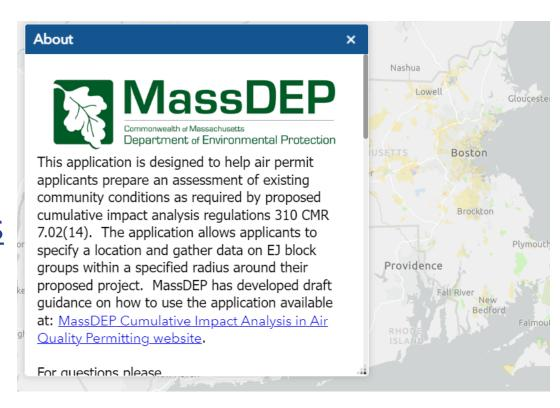
Using OTA's Mapping Tool: Live Demo



Additional Mapping Tools

Massachusetts

MassDEP Cumulative Impact Analysis



MA DPH Environmental Justice Tool

Map How-to

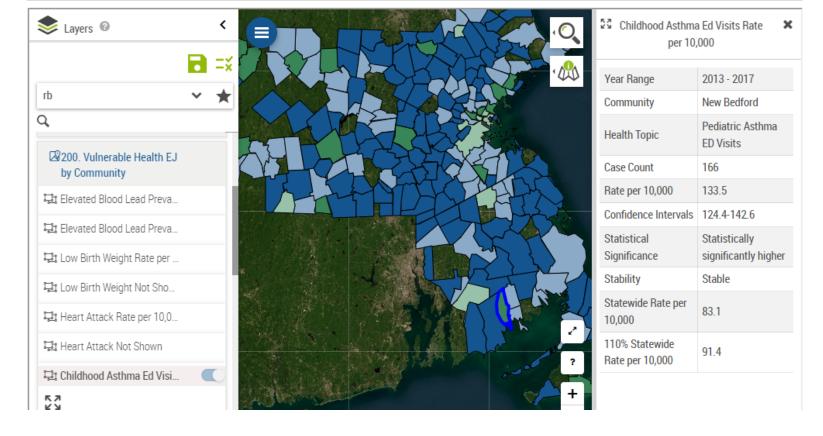
Buffer Selection Tutorial

Map Glossary



Custom Mapping

The "Vulnerable Health EJ by Census Tract" data layers are in the process of being updated to 2020 Census Tract boundaries. The "Vulnerable Health EJ by Census Tract" data layers currently displayed, are mapped to 2010 Census Tract boundaries. If you have any questions, please email us at DPH-MA-EPHT@mass.gov.

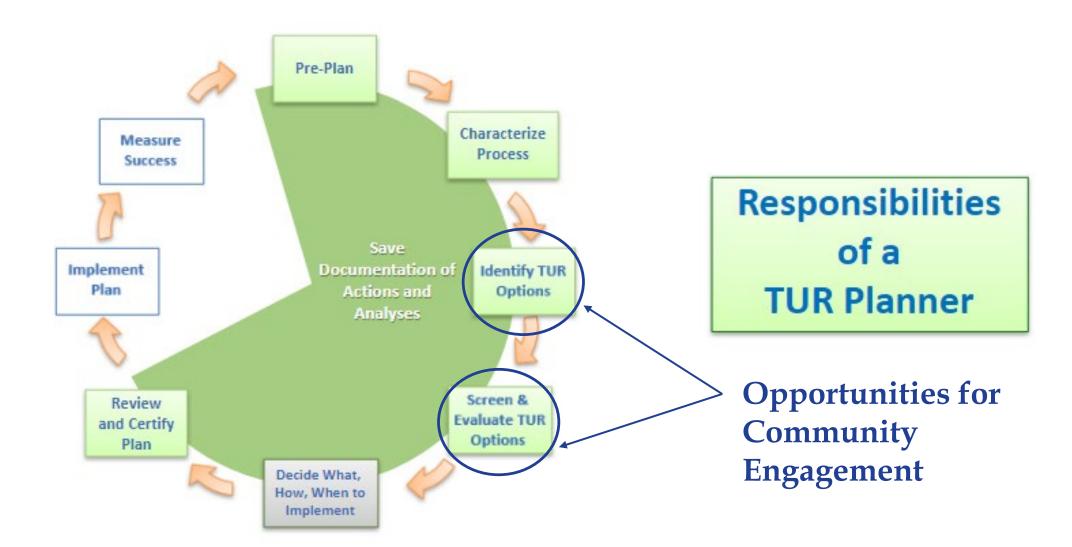


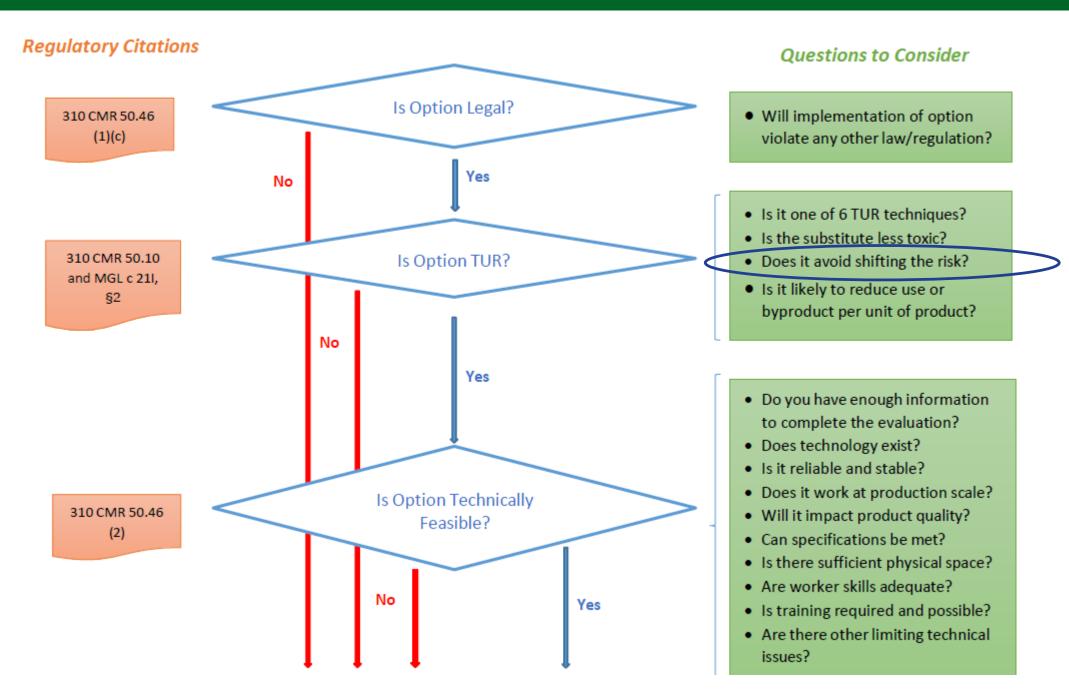
Additional Mapping Tools

Massachusetts
 Department of Public

 Health Environmental
 Justice Mapping Tool

The TUR Planning Cycle





Contact Us

Kari Sasportas, MSW, MPH, REHS/RS

Outreach & Chemical Policy Analyst

kari.sasportas@mass.gov

Website: mass.gov/ota



: <u>linkedin.com/company/mass-ota</u>







Visit OTA's case study library

